## WELCOME ABOARD!

LYNX operates 80 Links to great places throughout Central Florida. If you don't see your destination here, CONTACT US and we can connect you to the right Link for your trip.

Riding LYNX is also easy on your wallet. You can pay for your trip as you board the bus:



Link 709 and LYMMO are currently Fare Free. Please see individual Link schedules for more

EXACT FARE REQUIRED No change given.

Ready to roll? Look inside for more info...

- Public Notice of Title VI Rights The Central Florida Regional Transportation Authority d/b/a LYNX:
- LYNX operates its programs and services without regard to race, color, and national origin in accordance with Title VI of the Civil Rights Act. Any person who believes she or he has been aggrieved by any unlawful discriminatory practice under Title VI may file a complaint with LYNX.
  For more information on LYNX: Civil Rights Program, and the procedures to file a complaint, contact, 407-841-2279 ext. 6117, email Title6officer@gotynx.com or visit our administrative office at 455 N. Garland Avenue, Orlando, Florida 32801. For more information, visit www.gotynx.com
  A complaint may file a complaint directly with the Eederal Transit Administration
- A complainant may file a complaint directly with the Federal Transit Administration Office of Civil Rights, Attention Title VI Program Coordinator, East Building, 5th Floor-TCR, 1200 New Jersey Avenue, SE, Washington, DC 20590. If information is needed in another language, contact 407-841-2279 ext. 6117.



LYNX is the public transit provider for Orange, Osceola and Seminole counties. Additional connectivity with Lake and Polk counties.

**CONTACT US** for information on fares, bus stops, schedules and trip planning:



THANK YOU FOR RIDING LYNX!

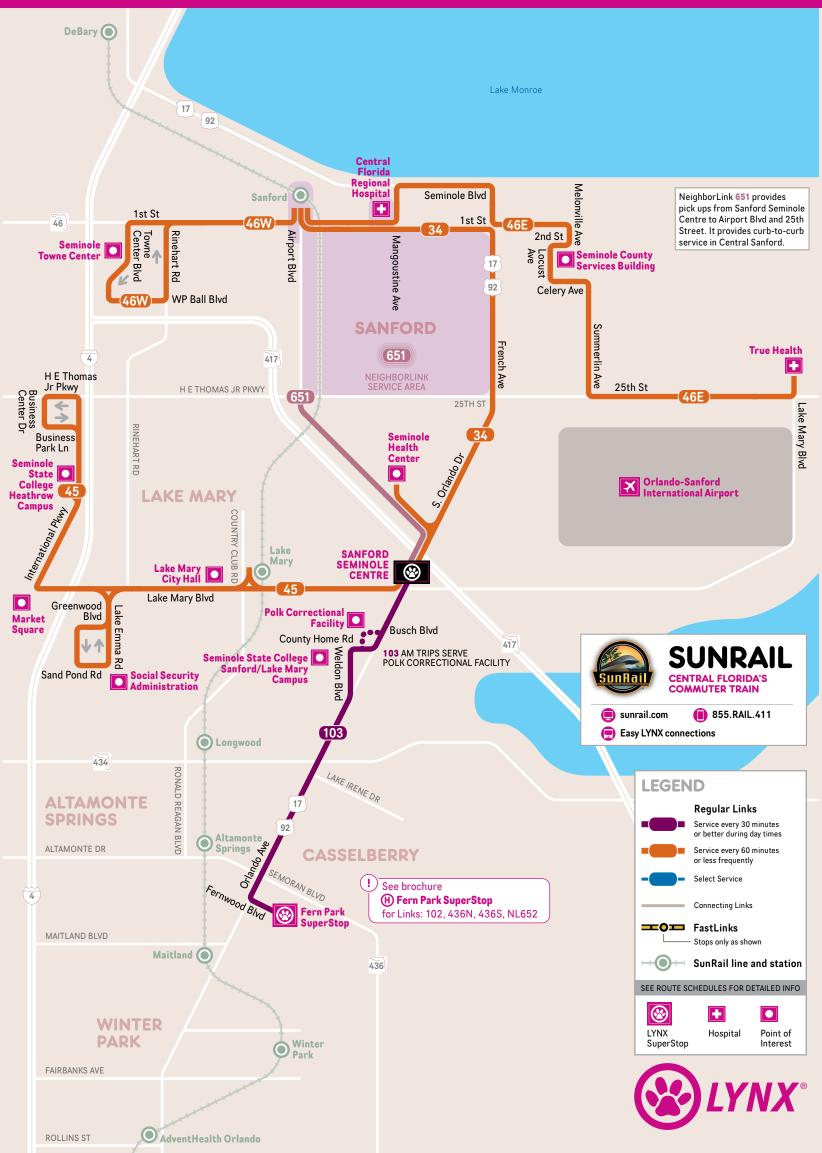




Schematic Map Not to Scale

NORTH

# SANFORD SEMINOLE CENTRE



# **BUS SERVICE FREQUENCY**

103

EFFECTIVE AUGUST 2022 - ALL BUS SERVICE FREQUENCIES ARE APPROXIMATE AND SUBJECT TO CHANGE Times indicate departures from the BEGINNING of the route. Diagrams show major points on each Link – buses make additional local stops along the way.



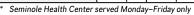
<b>FIRST T</b>	RIP	5:30 am	6:15 am	6:50 am
DAY	6–9 am	:00, :30		
	9 am–5 pm	:30	:15	:50
	5–8 pm	:00, :30	1.15	
EVE	8–9 pm	:30		
		0.15	0.15	7.00

9:15 pm 8:15 pm 7:50 pm LAST TRIP Seminole Health Center served Monday-Friday only





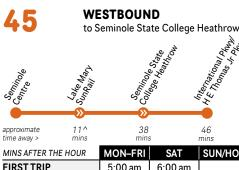
time away >	mins	mi	ns	mins
MINS AFTER	THE HOUR	MON-FRI	SAT	SUN/HOL
FIRST TRI	Ρ	5:45 am	6:35 am	7:03 am
DAY	6–7 am	:15, :45		
	7–9 am	:15, :45		
	9 am–5 pm	:45		
	5–6 pm	-6 pm : <b>15</b> , : <b>45</b> : <b>35</b>		:03
	6–7 pm	:15, :50		:03
EVE	7–8 pm	:20, :50		
	8–9 pm	:50		
LAST TRIP	)	9:45 pm	8:35 pm	8:03 pm
* Seminole	Health Contor	served Monda	-Friday only	





time away >	mins	mins	mins	mins
MINS AFT	ER THE HOUR	MON-FRI	SAT	SUN/HOL
FIRSTT	RIP	5:35 am	5:40 am	
DAY	5–8:15 am	:05, :35		]
	8:15 am–4 pm	:30		
	4–5 pm	:00, :30, :55	:40	NO SERVICE
	5–6 pm	:25, :00		
EVE	6–8 pm	:30		
LAST TR	RIP.	8:30 pm	7:40 pm	
	kiP Tura Sun Bail atati			

Bus serves SunRail station directly Monday-Friday and stops on the street in front of Station on Saturdays



MINS AFT	TER THE HOUR	MON-FRI	SAT	SUN/HOL
<b>FIRST</b> T	RIP	5:00 am	6:00 am	
DAY	5:15–6 am	:30, :55		
	6–8 am	:25, :55		
	8 am–3 pm	:25	:00	NO SERVICE
	3–6 pm	:25, :55		DEINTICE
EVE	6–7 pm	:30		
LAST TI	RIP	7:30 pm	7:00 pm	

Bus serves SunRail station directly Monday-Friday and stops on the street in front of Station on Saturdays.





,				
MINS AFT	ER THE HOUR	MON-FRI	SAT	SUN/HOL
<b>FIRST TI</b>	RIP	6:00 am	6:45 am	
DAY	6–8 am	:00, :30		]
	8 am–4 pm	:00	:45	NO SERVICE
EVE	4–7 pm	:00, :30		JERVICE
LAST TR	IP	6:30 pm	6:45 pm	]



approximate

WESTBOUND to Sanford SunRail



time a	way >	mins		mins
MINS	AFTER THE HOUR	MON-FRI	SAT	SUN/HOL
FIRS	TTRIP	5:30 am	6:20 am	
DAY	5–7:30 am	:00, :30	:20	
	7:30 am–4:30 pm	:30	.20	NO SERVICE
EVE	4:30–7 pm	:00, :30	:20	
LAS	I TRIP	7:00 pm	6:20 pm	

EASTBOUND to Sanford SunRail



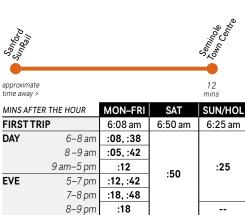
approximate time away >				14 mins
MINS AFTER	THE HOUR	MON-FRI	SAT	SUN/HOL
FIRST TRI	Р	5:20 am	6:05 am	6:39 am
DAY	5–8 am	:20, :50		
	8–9 am	:20		
	9 am–5 pm	:25		:39
EVE	5–6 pm	:25, :55	:05	.39
	6–7 pm	:23, :53		
	7–8 pm	:30		
	8–9 pm	:32		
LAST TRIF	>	9:32 pm	9:05 pm	7:39 pm

WESTBOUND

to Seminole Town Centre



LAST TRIP



9:08 pm

9:50 pm

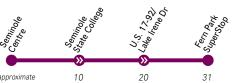
7:25 pm

### to Seminole Centre 12.00×1 Ó approximate 31 12 20

NORTHBOUND

> mins	mins		mins
TER THE HOUR	MON-FRI	SAT	SUN/HOL
RIP	5:10 am	5:35 am	6:15 am
5–6 am	:10, :40	:35	
6 am–7 pm	:00, :20, :40	·05 ·35	:15
7–8 pm	.05	,	
8–9 pm	:35	:35	
RIP	9:35 pm	9:35 pm	7:15 pm
	<b>RER THE HOUR</b> <b>RIP</b> 5–6 am 6 am–7 pm 7–8 pm 8–9 pm	TER THE HOUR      MON-FRI        IRIP      5:10 am        5-6 am      :10,:40        6 am-7 pm      :00,:20, :40        7-8 pm      :35	TER THE HOUR      MON-FRI      SAT        IRIP      5:10 am      5:35 am        5-6 am      :10,:40      :35        6 am-7 pm      :00,:20, :40      :05,:35        7-8 pm      :35      :35        8-9 pm      :35      :35

SOUTHBOUND to Fern Park



time away >	mins	mins mins		mins
MINS AFTE	R THE HOUR	MON-FRI	SAT	SUN/HOL
FIRST TR	IP	5:05 am	5:15 am	5:40 am
DAY	5–6 am	:05, :35		
	6 am–6 pm	:00, :20, :40	:15, :45	:40
EVE	6–7 pm	:00, :30	,	
	7–8 pm	.00		
NIGHT	8–10 pm	:20	:15	
LAST TRI	P	10:20 pm	10:15 pm	7:40 pm

# 651

#### **NEIGHBORLINK** Goldsboro

NeighborLink 651 is based at Sanford Seminole Centre. It provides pick ups along Airport Blvd and U.S. Hwy 17/92 between Seminole Centre and 25th St. It operates as a curb-to-curb service within Goldsboro and serves the Sanford SunRail Station with advanced reservations.

Passengers must call 407-244-0808 at least two hours in advance to arrange a pickup in the curbto-curb service area of Goldsboro or use the NeighborLink app.

MINS AFTER THE HOUR	MON-FRI	SAT	SUN/HOL
FIRST TRIP	5:00 am	5:00 am	
DAY	:00	:00	NO SERVICE
LAST TRIP	8:00 pm	8:00 pm	02.002



### **CAN'T FIND YOUR LINK?**

LYNX has 21 brochures, listed below, to help you find your bus. Each one shows the Links serving a certain area, like Fern Park, or a particular service, like LYMMO. You can also use the table to the right, which shows each Link and the brochure it appears on. Note that some Links are shown on more than one brochure.

### LYNX BUS SERVICE BROCHURES

- Apopka SuperStop
- B Colonial Plaza SuperStop
- © Colonial Dr East/West
- ៙ Colonial Dr West/West Oaks Mall
- E Destination Parkway
- Ð Dixie Belle Dr & Gatlin Ave
- 6 FastLink Services
- H Fern Park SuperStop
- $\bigcirc$ Florida Mall SuperStop
- ĸ Kissimmee Intermodal Station
- LYNX Central Station

### **QUESTIONS?**

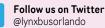






- M LYMMO (N)Orlando International Airport  $\bigcirc$ Poinciana Walmart Center P Rosemont SuperStop 0 Sanford Seminole Centre R SunRail Connections  $(\mathbb{S})$ UCF Area
  - $\bigcirc$ Disney Area
  - 0 Washington Shores SuperStop
  - $(\mathbb{V})$ Winter Park Village Area





	Link	Brochure	Link
	1	RV	40
	3	ĒŪ	42
	6	BF	44
	7	$\bigcirc$	44 45
	8	ĒŪ	46E
	9	PRV	46W
	10	K	48
	11	LNR	49
	13	BLS	51
	15	LS	54
	18	KLR	55
	19	ŪŪ	56
	20	ŪŪ	57
	21	ŪŪ	102
	23	PRV	103
)	24	$\bigcirc$	104
	25	ŪŪ	105
	26	<b>K</b> 0	106
	28	© L	107
	29	©L	108
	34	QR	111
	36	0	125
	37	$\bigcirc$	155
	38	EL	300

Brochure	Link	Brochure
DRU	301	T
EUNR	302	PT
A	303	ŪŪ
QR	304	1
QR	306	ORT
QR	312	DT
<u>©</u> (L)	350	EUT
<u>©</u> U	405	A
BUN	426	0
DU	434	RS
r B (T)	436N	<b>AHR</b>
BD	436S	<b>FHN</b>
<b>K</b> Ū	443	PRV
ÐŪ®V	709	ĸ
ÐQ	******	
BCLS		
000		
AUP		
DŪ		
D®		
ĒŪNR		
DUR		
K R		

 $\bigcirc$ 

Link	Brochure
FastLi	nk
407	<u>©</u> KN
418	GUR
441	GOKL
LYMM	0
$\mathbb{D}$	Orange Line
	Lime Line
M	<b>Grapefruit Line</b>
*****	

NeighborLink	
601	0
604	OR
621	S
622	<b>(S)</b>
641	E
651	QR
652	<b>A</b> H <b>R</b> ♥
811	D
812	© D
813	D
831	KR