# WELCOME ABOARD!

LYNX operates 80 Links to great places throughout Central Florida. If you don't see your destination here, CONTACT US and we can connect you to the right Link for your trip.

Riding LYNX is also easy on your wallet. You can pay for your trip as you board the bus:

### ONE RIDE | ALL-DAY \$2.00 \$4.50 Regular Regular \$1.00 \$2.25 information. EXACT FARE REQUIRED with LYNX with LYNX discount fare ID discount fare ID

Link 709 and LYMMO are currently Fare Free. Please see individual Link schedules for more

No change given.

Ready to roll? Look inside for more info...

### Public Notice of Title VI Rights

- The Central Florida Regional Transportation Authority d/b/a LYNX:
- LYNX operates its programs and services without regard to race, color, and national origin in accordance with Title VI of the Civil Rights Act. Any person who believes she or he has been aggrieved by any unlawful discriminatory practice under Title VI may file a complaint with LYNX.
  For more information on LYNX: Civil Rights Program, and the procedures to file a complaint, contact, 407-841-2279 ext. 6117, email Title6officer@gotynx.com or visit our administrative office at 455 N. Garland Avenue, Orlando, Florida 32801. For more information, visit www.gotynx.com
  A complaint may file a complaint directly with the Eederal Transit Administration
- A complainant may file a complaint directly with the Federal Transit Administration Office of Civil Rights, Attention Title VI Program Coordinator, East Building, 5th Floor-TCR, 1200 New Jersey Avenue, SE, Washington, DC 20590.
- If information is needed in another language, contact 407-841-2279 ext. 6117.



LYNX is the public transit provider for Orange, Osceola and Seminole counties. Additional connectivity with Lake and Polk counties.

**CONTACT US** for information on fares, bus stops, schedules and trip planning:

407-841-5969	phone
golynx.com	web

**THANK YOU FOR RIDING LYNX!** 





Other accessible formats available upon request

NORTH

Schematic Map

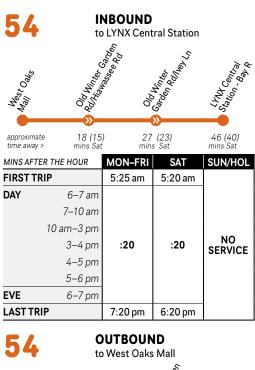
Not to Scale

COLONIAL DR WEST/WEST OAKS MALL



# **BUS SERVICE FREQUENCY**

EFFECTIVE APRIL 2022 - ALL BUS SERVICE FREQUENCIES ARE APPROXIMATE AND SUBJECT TO CHANGE Times indicate departures from the BEGINNING of the route. Diagrams show major points on each Link – buses make additional local stops along the way.





### **NEIGHBORLINK** 611 Ocoee

NeighborLink 611 is based out of the West Oaks Mall SuperStop. The service area includes the area northwest of the West Oaks Mall and east of Crown Point Road.

Passengers must call 407-244-0808 at least two hours in advance to arrange a pickup or use the NeighborLink app.

MINS AFTER THE HOUR	MON-FRI	SAT	SUN/HOL
FIRST TRIP	5:50 am	5:50 am	
ALL-DAY	:50	:50	NO SERVICE
LAST TRIP	7:50 pm	7:50 pm	0202

\* Reservation Required for 6:50 am & 5:50 pm trips on Clarcona Rd to Keene Rd

# **NEIGHBORLINK** Winter Garden

NeighborLink 612 is based out of the Winter Garden Regional Shopping Center at SR 50 and Park Avenue. The service area includes points west of the NeighborLink 611 to the Lake County line, serving the communities of Winter Garden and Oakland.

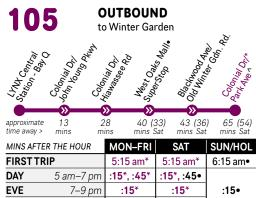
Passengers must call 407-244-0808 at least two hours in advance to arrange a pickup or use the NeighborLink app.

MINS AFTER THE HOUR	MON-FRI	SAT	SUN/HOL
FIRST TRIP	5:55 am	6:10 am	
ALL-DAY	:55*	:10	NO SERVICE
LAST TRIP	7:25 pm	7:10 pm	OLIVIOL
* 90 minute service after 5:55 pm Monday to Friday			

INBOUND 105 to LYNX Central Station ò approximate 26 29 41 54 65 time away > mins MINS AFTER THE HOUR MON-FRI SUN/HOL SAT **FIRST TRIP** 5:05 am\* 5:07 am\* 5:05 am\* :07, :37 DAY 5–6 am :35, :<mark>35</mark>• :05 6–7 am :05, :30 :07, :36 :40• 7–9 arr :36, :40 :00, :30 9 am–5 pm :33, :<mark>35</mark> :00 EVE :00, :35 5-6 pm :35, :**40** 6-7 pm :05, :35 :36, :**40** 7–9 pm :05 :15 EVE 9-10 pm :35 :36 LAST TRIP 10:35 pm\* 7:00 pm 10:43 pm\*

Trips start from West Oaks Mall SuperStop to LYNX Central Station

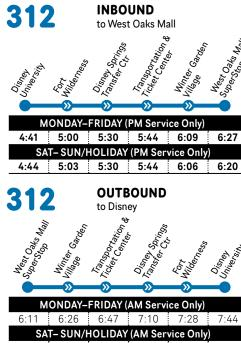
- \*\* Service starts at West Oaks Mall SuperStop at 5:05 am
- Trips shown in purple start from Winter Garden Shopping Center and serve West Oaks Mall SuperStop to LYNX Central Station. All trips start from Winter Garden Shopping Center 5:35 am to 8:05 pm (Mon-Fri) and Hourly (Sat)
- ^ All Sunday trips starts from West Oaks Mall



NIGHT 9–11 pm :15• :15• 11:15 pm• 11:15 pm• 9:15 pm• LAST TRIP Trips end at West Oaks Mall SuperStop. Early morning trip starts

from West Oaks Mall SuperStop to Park Ave at 5:11 am (Mon-Fri) Trips end at Colonial Dr/Park Ave

^ All Sunday trips serve Blackwood Ave/Old Winter Garden Rd



M	RIDAY (AM Service Only)				
F	7:44	7:28	7:10	6:47	
A	)	vice Only	(AM Ser	OLIDAY	
	7.77	7.07	7.10	C. / 7	

6:14 6:28 6:47 7:10 7:27 Light numbers are AM Times

Bold numbers are PM Times



INBOUND

approximate time away > i		00	4/ 55 nins mins	62 mins
MINS AFTE	R THE HOUR	MON-FR	SAT	SUN/HOL
FIRST TR	IP	4:20 am	4:15 am	4:50 am
DAY	4–5 am	:20, :50	.15 ./ 5	:50
	5–6 am	:10, :30, :5	- :15, :45	
	6–7 am	:10, :40		
	7–8 am	:05, :25, :4	5	
	8 am–2 pm	:15, :45	.10.70	:45
	2–5 pm	:05, :25, :4		:45
EVE	5–6 pm	:05, :35		
	6–7 pm	:05, :40		
	7–8 pm	.10 ./ 0	:40	
	8–9 pm	:10, :40	:45	
NIGHT	9–11 pm	:45	:45	:00*
LAST TRI	P	11:45 pm	11:45 pm	7:45 pm

9:00 and 10:00 pm trips end at Silver Star/John Young Pkwy



OUTBOUND

to West Oaks Mall

approximate 44 (36) mins Sat 9 18 (17) mins Sat 35 (30) mins Sat 54 (44) mins Sat 65 (54) mins Sat ne away > mins mins

MINS AFTER THE HOUR		MON-FRI	SAT	SUN/HOL
<b>FIRST T</b>	RIP	4:30 am	5:00 am	4:45 am
DAY	5–6 am	:00, :30		
	6–7 am	:00, :20, :40		
	7 am–3 pm	:00, :30	:00, :30	
	3–6 pm	:00, :20, :40		:45
EVE	6–7 pm	:00, :20, :45		
	7–8 pm	.15 ./5	:00, :45	
NIGHT	8–10 pm	:15, :45		
	10 pm–12 am	:45	:45	
LAST TRIP		12:45 am	12:45 am	8:45 pm

### **NEIGHBORLINK** 613 **Pine Hills**

NeighborLink 613 is based out of the West Oaks Mall SuperStop. The service area includes the area east of the West Oaks Mall and south of Silver Star Road, west of Pine Hills Road and north of Colonial Drive.

Passengers must call 407-244-0808 at least two hours in advance to arrange a pickup or use the NeighborLink app.

Brochure

(t)

PT

()

ORT

EUT

 $\bigcirc \bigcirc$ 

A

0

K

RS

**AHR** 

FHN

PRV

MINS AFTER THE HOUR	MON-FRI	SAT	SUN/HOL
FIRST TRIP	6:25 am	6:25 am	
ALL-DAY	:25	:25	NO SERVICE
LAST TRIP	7:25 pm	7:25 pm	

# **CAN'T FIND YOUR LINK?**

LYNX has 21 brochures, listed below, to help you find your bus. Each one shows the Links serving a certain area, like Fern Park, or a particular service, like LYMMO. You can also use the table to the right, which shows each Link and the brochure it appears on. Note that some Links are shown on more than one brochure.

### LYNX BUS SERVICE BROCHURES

**(A)** Apopka SuperStop

- **B** Colonial Plaza SuperStop
- © Colonial Dr East/West
- ៙ Colonial Dr West/West Oaks Mall
- E Destination Parkway
- F Dixie Belle Dr & Gatlin Ave
- 6 FastLink Services
- Fern Park SuperStop  $\oplus$
- $\bigcirc$ Florida Mall SuperStop
- (K) Kissimmee Intermodal Station
- ᡅ LYNX Central Station

# **QUESTIONS?**







- M LYMMO (N) Orlando International Airport  $\bigcirc$ Poinciana Walmart Center P Rosemont SuperStop 0 Sanford Seminole Centre R SunRail Connections
  - (s)UCF Area
  - ⓓ Disney Area
  - 0 Washington Shores SuperStop
  - $(\mathbf{V})$ Winter Park Village Area



Follow us on Twitter @lynxbusorlando

Link	Brochure	Link
1	RV	40
3	FL	42
6	BF	44
3 6 7	$\bigcirc$	45
8	EL	46E
9	PRV	46W
10	K	48
11	LNR	49
13	BLS	51
15	LS	54
18	KLR	55
19	$\bigcirc \bigcirc$	56
20	$\bigcirc \bigcirc$	57
21	$\bigcirc \bigcirc$	102
23	PRV	103
24	U	104
25	ŪU	105
26	K0	106
28	©L	107
29	Ôſ	108
34	QR	111
36	ŪU	125
37	$\bigcirc$	155
38	EL	300

Link	Brochure	Link
40	<u>U</u> RU	301
42	EUNR	302
44		303
45	@R	304
46E	QR	306
46W	@R	312
48	© L	350
49	© L	405
51	BLN	426
54	DL	434
55		436N
	®(T)	436S
57	<b>W</b> U	443
102	HURV	709
103	<b>H</b> Q	
104	BCLS	
105	OOL	
106	AUP	
107	$\bigcirc$	
108	Ū®	
111	EUNR DUR	
125		
155	KR	
300	$\bigcirc$	

_	Link	Brochure	
_	FastLink		
	407	GNK	
	418	GUR	
	441	GUKL	
	LYMM	0	
	$\mathbb{D}$	Orange Line	
	<b>L</b> M	Lime Line	
		<b>Grapefruit Line</b>	
• •	********		

-	NI - 11 - 1 - 1		
	Neigh	nborLink	
	601	0	
	604	OR	
	611	D	
	612	©D	
	613	D	
	621	Ś	
	622	Ś	
	641	Ē	
	651	(Q)(R)	
	652	(A)(H)(R)(V)	
	831	(K) (R)	
		00	