WELCOME ABOARD!

LYNX operates 80 Links to great places throughout Central Florida. If you don't see your destination here, CONTACT US and we can connect you to the right Link for your trip.

Riding LYNX is also easy on your wallet. You can pay for your trip as you board the bus:

ONE RIDE ALL-DAY LYMMO \$4.50 \$**2.00** Regular Regular \$1.00 \$2.25 information. with LYNX discount fare ID with LYNX discount fare ID No change given.

is currently Fare Free. Please see individual Link schedules for more EXACT FARE REQUIRED

Ready to roll? Look inside for more info...

- Public Notice of Title VI Rights The Central Florida Regional Transportation Authority d/b/a LYNX: LYNX operates its programs and services without regard to race, color, and national
 origin in accordance with Title VI of the Civil Rights Act. Any person who believes they
 have been aggrieved by any unlawful discriminatory practice under Title VI may file a
 complaint with LYNX.
- complaint with LTNA. For more information on LYNX⁻ Civil Rights Program, and the procedures to file a complaint, contact, 407-841-2279 ext. 6171, email Title6officer@golymx.com, or visit our administrative office at 455 N. Garland Avenue, Orlando, Florida 32801. For more information, visit www.golymx.com.
- Inquiries or complaints related to Title VI may be sent in writing to LYNX Title VI Officer, 455 N. Garland Avenue, Orlando, Florida 32801.
- Uttleer, 45b N. Garland Avenue, Orlando, Florida 32801.
 A complainant may file a complaint directly with the Federal Transit Administration by filing a complaint with the Office of Civil Rights, Attention: Title VI Program Coordinator, East Building, 5th Floor-TCR, 1200 New Jersey Avenue, SE, Washington, DC 20590.
 If information is needed in another language, contact 407-841-2279.



LYNX is the public transit provider for Orange, Osceola and Seminole counties. Additional connectivity with Lake and Polk counties.

CONTACT US for information on fares, bus stops, schedules and trip planning:

407-841-5969	phone
golynx.com	web

THANK YOU FOR RIDING LYNX!

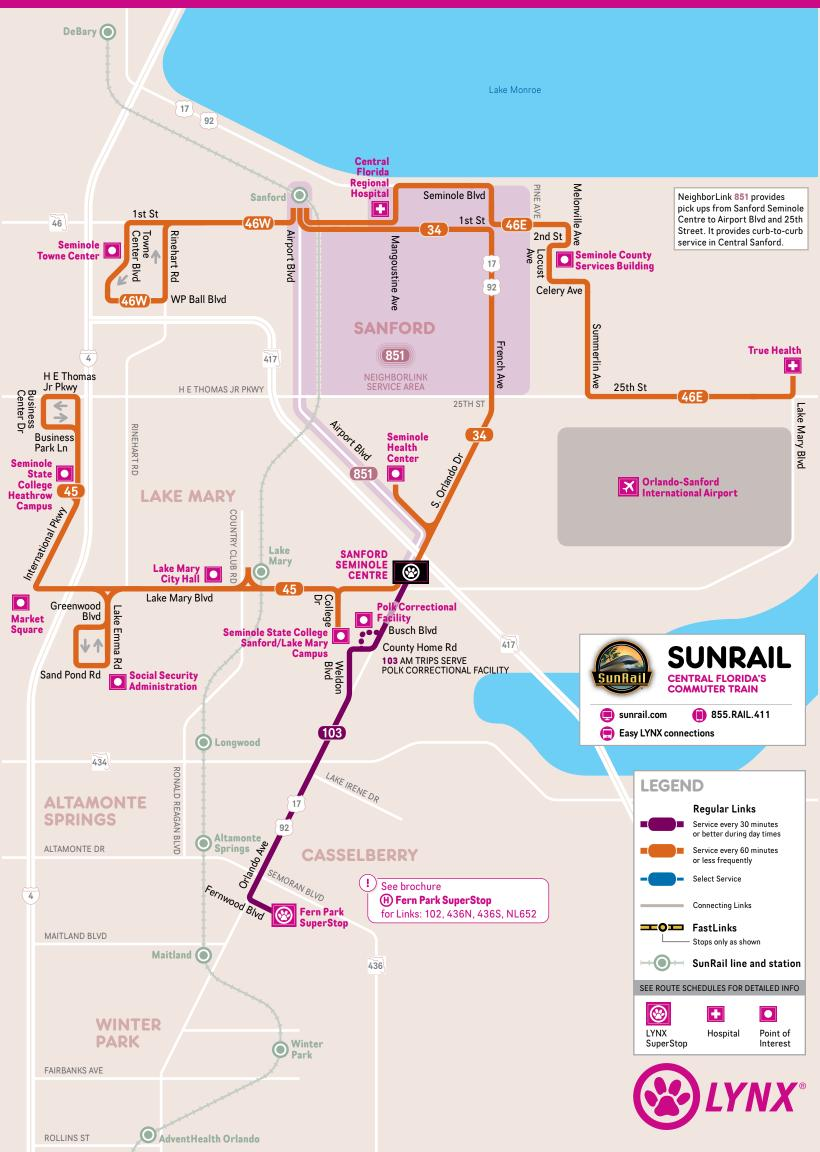




Schematic Map Not to Scale

NORTH

SANFORD SEMINOLE CENTRE



BUS SERVICE FREQUENCY

EFFECTIVE APRIL 2023 - ALL BUS SERVICE FREQUENCIES ARE APPROXIMATE AND SUBJECT TO CHANGE Times indicate departures from the BEGINNING of the route. Diagrams show major points on each Link – buses make additional local stops along the way.

45





LAST TRIP 9:20 pm 8:20 pm 7:50 pm

Seminole Health Center served Monday–Friday only

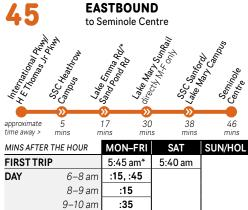


FIRST TRIP		5:45 am	6:25 am	7:00 am
DAY	6–9 am	:15, :45		
	9 am–5 pm	:45		
	5–6 pm	:15, :45	:25	:00
	6–7 pm	:15, :50	:25	
EVE	7–8 pm	:20, :50		
	8–9 pm	:50		
LASTTF	RIP	9:45 pm	8:25 pm	8:00 pm

WESTBOUND

to Seminole State College Heathrow

* Seminole Health Center served Monday–Friday only



46 mins approximate 9 mins 17 mins 33 mins 42 mins 50 mins SUN/HOL MINS AFTER THE HOUR MON-FRI SAT SUN/HOL FIRST TRIP 5:00 am 6:00 am 6:00 am 100 am				<u>>></u>			
SUN/HOL MINS AFTER THE HOUR MON-FRI SAT SUN/HOL FIRST TRIP 5:00 am 6:00 am 130,:50 DAY 5-6 am :30,:50 120,:50 120,:50 120,:50 110-11 am 135 110-11 am 135 110-11 am 120,:50 100 SERVICE EVE 7-4 pm 15,:45 15,:45 15,:45 15,:45 15,:45 145 145 145 145 145 145 15,:45 15,:45 15,:45 145 <td< th=""><th></th><th></th><th></th><th></th><th></th><th></th></td<>							
FIRST TRIP 5:00 am 6:00 am DAY 5-6 am :30,:50 6-8 am :20,:50 8-10 am :20 10-11 am :35 11 am-2 pm :20 2-4 pm :45 EVE 7-8 pm :45		MINS AFTE	R THE HOUR	MON-FRI	SAT	SUN/HOL	
NO SERVICE NO SERVICE NO SERVICE NO SERVICE NO SERVICE NO SERVICE NO SERVICE NO SERVICE NO SERVICE NO SERVICE NO SERVICE NO SERVICE NO SERVICE	SON/HOL	FIRST TR	IP	5:00 am	6:00 am		
NO SERVICE EVE 7-8 pm :45 :00 :00 :00 :00 :00 :00 :00 :00 :00 :0		DAY	5–6 am	:30, :50			
NO SERVICE 10-11 am :35 :00 NO :20 SERVICE 02-4 pm :45 :00 SERVICE 04-7 pm :15,:45 :15,:45 :15,:45 EVE 7-8 pm :45 :15,:45			6–8 am	:20, :50			
NO SERVICE 11 am-2 pm 2-4 pm :20 :45 :00 SERVICE EVE 7-8 pm :45 : : : : : : : : 10 : 10 : 10 : 10 : 10 : 10 : 10 : 10 : 10 : 10 <td colspa<="" th=""><th></th><th></th><th>8–10 am</th><th>:20</th><th></th><th></th></td>	<th></th> <th></th> <th>8–10 am</th> <th>:20</th> <th></th> <th></th>			8–10 am	:20		
NO SERVICE			10–11 am	:35			
SERVICE 2-4 pm :45 4-7 pm :15,:45 EVE 7-8 pm :45	NO		11 am–2 pm	:20	:00	SERVICE	
4–7 pm : 15,:45 EVE 7–8 pm : 45			2–4 pm	:45			
			4–7 pm	:15, :45			
		EVE	7–8 pm	:45			
LAST I KIP 7:45 pm 7:00 pm		LAST TRI	P	7:45 pm	7:00 pm		

46E

EVE

LAST TRIP

:35 LAST TRIP 7:40 pm 8:35 pm First trip starts at 5:25 am from Lake Emma Rd/Sand Pond Rd

:20

:35

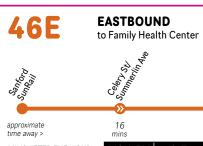
:25

:35

:45

:15, :45

:40



10–11 am

12–1 pm

1–3 pm

3–4 pm

4–7 pm

7–9 pm

11 am–12 pm

EVE

MINS AFTE	R THE HOUR	MON-FRI	SAT SUN/HC	
FIRSTTR	RIP.	6:00 am	6:45 am	
DAY	6–8 am	:00, :30		
	8 am–4 pm	:00	:45	NO SERVICE
EVE	4–7 pm	:00, :30		DERVICE
LASTTR	IP	6:30 pm	6:45 pm	



EASTBOUND to Sanford SunRail



30 mins

ord iii	
Sunne	
-0	

approximate time away >				14 mins
MINS AFTE	R THE HOUR	MON-FRI	SAT	SUN/HOL
FIRST TRIP		5:20 am	6:00 am	6:40 am
DAY	5–8 am	:20, :50		
	8 am–5 pm	:20	:00	:40
	5–7 pm	:20, :50	.00	.40
EVE	7–9 pm	:20		

Celery St approximate 10 mins 26 mins time awav > MINS AFTER THE HOUR MON-FRI SUN/HOL SAT **FIRST TRIP** 5:30 am 6:15 am DAY 5-8 am :00, :30 NO 8 am-5 pm :30 :15 SERVICE


:00, :30

7:00 pm

6:15 pm


WESTBOUND

to Sanford SunRail



5–7 pm

approximate time away >				12 mins
MINS AFTE	R THE HOUR	MON-FRI	SAT	SUN/HOL
FIRSTTR	RIP.	6:05 am	6:45 am	6:25 am
DAY	6–9 am	:05, :35		
	9 am–5 pm	:05	:45	:25
EVE	5–8 pm	:05, :35	.40	
	8–9 pm	:05		



<u> </u>	Ŵ)	-
approximate time away >		2 mi		31 mins
MINS AFT	ER THE HOUR	MON-FRI	SAT	SUN/HOL
FIRST T	RIP	5:10 am	5:35 am	6:15 am
DAY	5–6 am	:10, :40	:35	
	6 am–7 pm	:00, :20, :40	:05, :35	:15
EVE	7–8 pm	.05	,	
NIGHT	8–9 pm	:35	:35	
LASTTR	RIP	9:35 pm	9:35 pm	7:15 pm

Seminol

03





time away s	111113		15	111113
MINS AFTE	R THE HOUR	MON-FRI	SAT	SUN/HOL
FIRST TR	IP	5:05 am	5:15 am	5:40 am
DAY	5–6 am	:05, :35		
	6 am–6 pm	:00, :20, :40	:15, :45	:40
EVE	6–7 pm	:00, :30	,	
	7–8 pm	.00		
NIGHT	8–10 pm	:20	:15	
LAST TRI	Ρ	10:20 pm	10:15 pm	7:40 pm

851

NEIGHBORLINK Sanford

NeighborLink 851 is based at Sanford Seminole Centre. It operates as on-demand service along Airport Blvd. between Seminole Centre and 25th St., in the Goldsboro area, and in downtown Sanford and the area as far east as Pine Ave. and Sanford Ave. Advanced reservations are reauired.

Passengers must call 407-244-0808 at least two hours in advance to arrange a pickup in the curb-tocurb service area or use the NeighborLink app.

MINS AFTER THE HOUR	MON-FRI	SAT	SUN/HOL
FIRST TRIP	5:00 am	5:15 am	
DAY	:00	:15	NO SERVICE
LAST TRIP	8:00 pm	8:15 pm	0202

LYNX LYNX NeighborLink PawPass See & Say					
Download our apps to help you pay your fare, report safety and security concerns and schedule your NeighborLink ride.					
GCOULD Download on the App Store					

LAST TRIP

9:20 pm 9:00 pm 7:40 pm

LAST TRIP

9:05 pm 9:45 pm 7:25 pm

CAN'T FIND YOUR LINK?

LYNX has 21 brochures, listed below, to help you find your bus. Each one shows the Links serving a certain area, like Fern Park, or a particular service, like LYMMO. You can also use the table to the right, which shows each Link and the brochure it appears on. Note that some Links are shown on more than one brochure.

LYNX BUS SERVICE BROCHURES

Apopka SuperStop

- **B** Colonial Plaza SuperStop
- © Colonial Dr East/West
- ៙ Colonial Dr West/West Oaks Mall
- E Destination Parkway
- Ð Dixie Belle Dr & Gatlin Ave
- **(G)** FastLink Services
- (\mathbf{H}) Fern Park SuperStop
- \bigcirc Florida Mall SuperStop
- ® Kissimmee Intermodal Station
- LYNX Central Station


QUESTIONS?




Visit us online qolynx.com



- M LYMMO (N)Orlando International Airport \bigcirc Poinciana Walmart Center
- P Rosemont SuperStop 0
 - Sanford Seminole Centre
- R SunRail Connections
- (\mathbb{S}) UCF Area
- ⓓ Disney Area
- 0 Washington Shores SuperStop
- \heartsuit Winter Park Village Area





Link	Brochure	Link	Brochure
1	RV	40	L RU
3	ĒŪ	42	EUNR
6	BF	44	A
7	ŪŪ	45	QR
8	ĒL	46E	QR
9	PRV	46W	QR
10	K	48	ÔŪ
11	<u>L</u> NR	49	<u>©</u> L
13	BLS	51	BUN
15	LS	54	OL
18	KLR	55	K
19	00	56	K)
20	ŪŪ	57	κu
21	0	102	HURV
23	PRV	103	HQ
24	0	104	BCLS
25	ŪŪ	105	COL
26	K 0	106	ALP
28	© L	107	\bigcirc
29	©L	108	() (K
34	QR	111	EUNR
36	ŪŪ	125	DLR
37	\bigcirc	155	KR
38	EL	300	ŪŪ

Brochure	Link	Brochure
	301	
EUNR	302	ି ଜୁମ
\land	303	ŪŪ
0 0 R	304	(T)
@®	306	0RT
0R	312	D
© L	350	EUT
©Ū	405	A
BUN	416	0
\bigcirc	426	0
K	434	RS
®(T)	436N	AHR
®0	436S	· · · · · · · · · · · · · · · · · · ·
HURV	443	PRV
HQ	612	K
BCUS		
©@©		
ALP		
\bigcirc		
Ū®		
EUNR		
DUR		

Link	Brochure	
FastLink		
407	GKN	
418	GUR	
441	GUKL	

LYMMO		
\mathbb{D}	Orange Line	
	Lime Line	
M	Grapefruit Line	
	_	
Neigh	borLink	
601	0	
603	0	
604	OR	
621	S	
641	Ē	
652	AHRV	
811	D	

 \bigcirc

(K) (R)

QR

៙

(s)

812

813

822

831

851