WELCOME ABOARD!

LYNX operates 88 Links to great places throughout Central Florida. If you don't see your destination here, CONTACT US and we can connect you to the right Link for your trip.

Riding LYNX is also easy on your wallet. You can pay for your trip as you board the bus:

ONE RIDE	ALL-DAY	Links 208, 416, and 427 observe a different
\$2.00	\$4.50	fare structure.
Regular	Regular	Please see individual Link schedules for more
\$1.00	\$2.25	information.
with LYNX discount fare ID	with LYNX discount fare ID	EXACT FARE REQUIRED No change given.
Ready to roll	? Look inside f	or more info

Notice of Title VI Rights:

Notice of Title VI Rights: LYNX operates its programs and services without regard to race, color, religion, gender, age, national origin, disability, or family status in accordance with Title VI of the Civil Rights Act. Any person who believes he or she has been aggrieved by any unlawful discriminatory practice related to Title VI may file a complaint in writing to LYNX Title VI Officer Desna Hunte, 455 N. Garland Avenue, Orlando, Florida 32801 or by calling (407) 254-6117, email dhunte@golynx.com or www.golynx.com. Information in other languages or accessible formats available upon request.



LYNX is the public transit provider for Orange, Osceola and Seminole counties. Additional connectivity with Lake and Polk counties.

CONTACT US for information on fares, bus stops, schedules and trip planning:

407-841-5969	phone
407-423-0787	tdd
golynx.com	web

THANK YOU FOR RIDING LYNX!

BROCHURE DESTINATION PARKWAY Links 8, 38, 42, 58, 111, NeighborLink 641



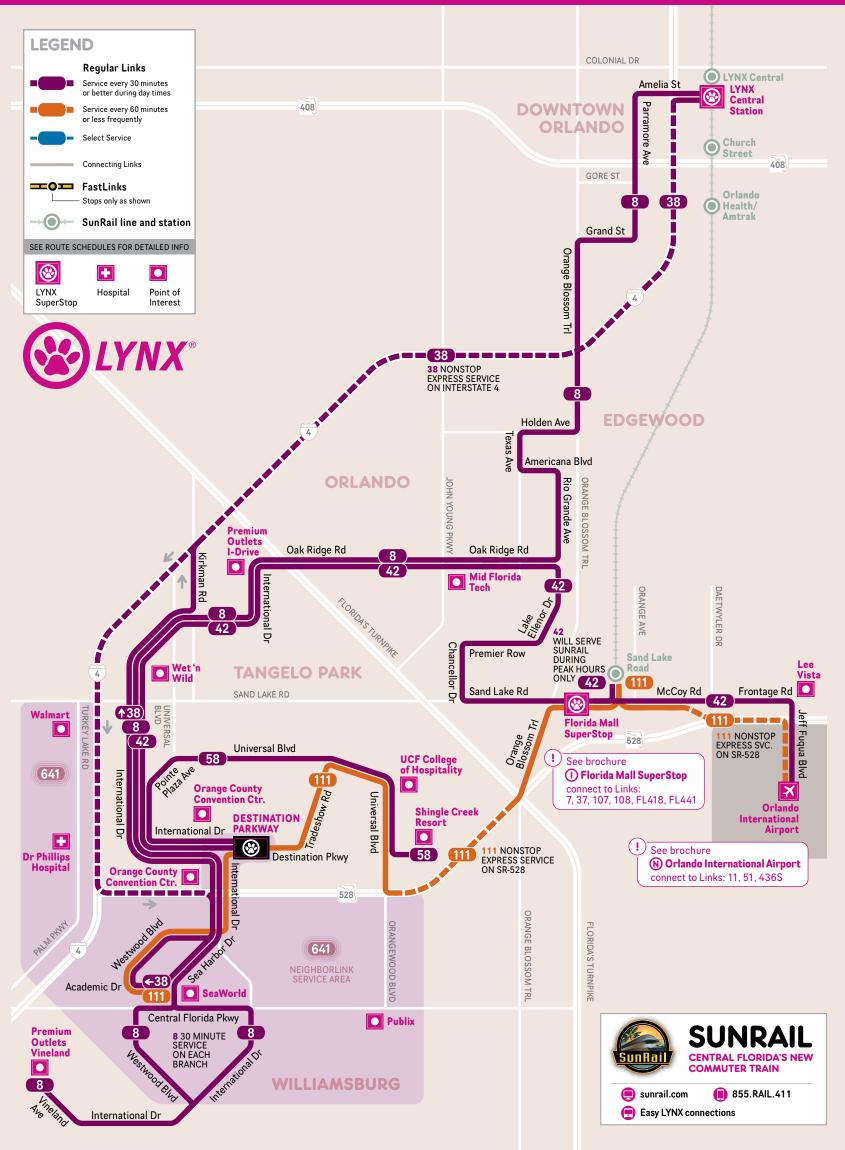
Effective: APRIL 2015

Other accessible formats available upon request

NORTH

Schematic Map Not to Scale

DESTINATION PARKWAY



BUS SERVICE FREQUENCY

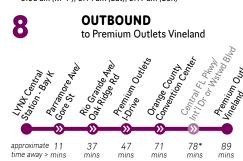
EFFECTIVE APRIL 2015 - ALL BUS SERVICE FREQUENCIES ARE APPROXIMATE AND SUBJECT TO CHANGE Times indicate departures from the BEGINNING of the route Diagrams show major points on each Link – buses make additional local stops along the way





approxima time away		10* mins	18 mins	40 mins	53 76 mins min	
MINS AF	TER	THE HC	UR	MON-FRI	SAT	SUN/HOL
FIRSTT	RI	Р		4:48 am ¤	4:57 am ¤	5:02 am ¤
DAY	Fir	st trip–	6 am	:00, :17, :30, :47	00.57	:02, :32
		6-	-7 am	:17, :30, :46, :53		:02, :32
7–10 am	:16, :23, :45, :53	:28, :57	:04, :32			
10 am–3 pm		:08, :23, :38, :53		:05, :32		
		3-	-4pm	:06, :21, :36, :49	:28, :43, :57	:05, :32, :50
		4-	5 pm	:04, :19, :34, :49	:13, :28, :57	:05, :20, :32
		5-	6 pm	:04, :19, :34, :50	:28, :57	:05, :32
EVE		6-	7 pm	:06, :21, :36, :51	:28	:05, :34
		7-	8 pm	:06, :39	:01, :31	:05, :35
		8–1	1 pm	:10, :39	.01, 131	:05, :35
NIGHT		11 pm-	-1 am	:40	:51	
LAST T	RIF)		1:40 am	11:51 pm	8:35 pm

Service alternates between International Dr and Westwood Blvd # First trip from Orlando Premium Outlets I-Drive at 4:48 am and 5:03 am (M-F), 5:14 am (Sat), 5:17 am (Sun)



47

mins

71

mins

approximate 11 37 time away > mins mins MINS AFTER THE HOUR

MINS AFTER THE HOUR		MON-FRI	SAT	SUN/HOL
FIRST TR	RIP	4:45 am	4:45 am	4:45 am
DAY	4–6:15 am		:15, :45	:15, :45
	6:15–7 am	:00, :15, :30, :45	:00, :15,	:00, :15,
	7–8 am	.50, .45	:30, :45	:30, :45
	8 am–7 pm		:15, :45	:15, :45
EVE	7 pm–9 pm	:15, :45	:15, :45	:15
NIGHT	9 pm–12 am	:15	:15	
LAST TR	IP	12:15 am	10:15 pm	7:15 pm

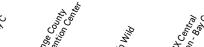
78*

mins

* Service alternates between International Dr and Westwood Blvd









MINS AFTER THE HOUR	MON-FRI	SAT	SUN/HOL
FIRST TRIP	6:00 am		
AM PEAK 6–8:20 am	:00, :20, :40		
MIDDAY 8:20a–3 pm	:20		
PM PEAK 3–5:40 pm	:00, :20, :40		0
LAST TRIP	5:40 pm		



MINS A	FTER THE HOUR	MON-FRI	SAT	SUN/HOL
FIRST	TRIP	5:45 am•	5:54 am•	5:03 am
DAY	5–8:30 am	:19, :49	:24, :54	:03
	8:30 am–4 pm	:04, :34	:11, :37	:46
	4–7 pm	:04, :34	:08, :39	:46
	7–11 pm	:18, :50	:13, :43	:59
LAST	TRIP	11:25 pm	11:24 pm	9:59 pm

* Sand Lake Road SunRail is served Mon–Fri 6:30–9:30 am and

5-8 pm only

First trips from Orlando Premium Outlets at 4:48 am, 5:18 am and 5:48 am (Mon-Fri), 4:47 am and 5:17 am (Sat)

WESTBOUND to Destination Parkway 49 79 20* 34 63 approximate time away > mins mins mins mins mins

MINS AFTER THE HOUR		SAT	SUN/HOL
FIRST TRIP		5:40 am ¤	6:15 am ¤
5–9 am	:13, :43		
9–10 am	:21, :50		
10 am–2 pm	:12, :42		
2–4 pm	:07, :38	:10, :40	:15
4–5 pm	:11, :30		
5–7 pm	:00, :30		
7–10 pm	:09, :41		
IP	10:10 pm	10:10 pm	9:15 pm
	SIP 5-9 am 9-10 am 10 am-2 pm 2-4 pm 4-5 pm 5-7 pm 7-10 pm	RIP 5:45 am x 5-9 am :13,:43 9-10 am :21,:50 10 am-2 pm :12,:42 2-4 pm :07,:38 4-5 pm :11,:30 5-7 pm :00,:30 7-10 pm :09,:41	RIP 5:45 am x 5:40 am x 5-9 am :13, :43 9-10 am :21, :50 10 am-2 pm :12, :42 2-4 pm :07, :38 4-5 pm :11, :30 5-7 pm :00, :30

* Sand Lake Rd SunRail served Mon-Fri 6–9 am and 4:30–7 pm only ¤ First trip from Florida Mall at 5:10 am and 5:40 am (Mon-Fri), 5:16 am and 5:41 am (Sat) and 5:45 am (Sun)



NORTHBOUND

MINS	AFTER THE HOUR	MON-FRI	SAT	SUN/HOL
FIRS	T TRIP		6:29 am	1
AM	6 am–9 am		:14, :44	
PM	1:44 pm–6 pm		:14, :44	
NIGH	T 10:14 pm–11 pm		:14, :44	
LAST	TRIP		11:14 pn	1
<u> </u>		0.45		15.15



approximate

time away >



mins

MINS A	AFTER THE HOUR	MON-FRI	SAT	SUN/HOL
FIRST	TRIP		7:00 am	
AM	7 am–9:30 am		:00, :30	
РМ	2 pm–6 pm		:00, :30	
NIGH	T 10 :30pm–11 pm		:30	
LAST	TRIP		11:30 pm	

mins

Service does not operate from 9:30 am to 2:00 pm and 6:30 pm to 10:00 pm

EASTBOUND to Orlando International Airport <u>ک</u>ز 20 G 2 \sim

SeaMorid	Destinat, Parkinat,	S Florids Me	Read Lak	Orlando Int'l'AirDor
approximate time away >	8 mins	25 mins	34* mins	48 mins
MINS AFTER T	HE HOUR	MON-FRI	SAT	SUN/HOL
FIRST TRIP		5:35 am	5:30 am	5:37 am
AM PEAK 5:	30 am–9 am	:05, :30	:30	:34
MIDDAY 9	am–4 pm	:30	:30	:33
PM PEAK 4	₄ pm−7 pm	:00, :30	:30	:33
NIGHT 7	pm–11 pm	:35	:30	:33
LAST TRIP		10:35 pm	10:30 pm	10:30 pm
* Sand Lake Road Sun Pail is served Monday-Eriday only				

Sand Lake Road SunRail is served Monday-Friday only

WESTBOUND to SeaWorld



MINS AFTER THE HOUR	MON-FRI	SAT	SUN/HOL
FIRSTTRIP	5:30 am	5:30 am	5:30 am
PEAK 5:30 am–8:30 am	:00, :30	:30	:30
MIDDAY 9 am-4 pm	:35	:30	:30
PEAK 4:30 pm–7:30 pm	:00, :30	:30	:30
NIGHT 8 pm-11 pm	:30	:30	:30
LAST TRIP	10:30 pm	10:30 pm	10:30 pm

* Sand Lake Road SunRail is served Monday-Friday only

641

NEIGHBORLINK Williamsburg

NeighborLink 641 is based at Destination Parkway. It operates in the area south of SR-528/Beachline Expressway, east of Westwood Boulevard, and includes all of the Williamsburg community. It also includes the area of Turkey Lake Road between Sand Lake Road and Central Florida Parkway

Passengers must call 407-244-0808 at least two hours in advance to arrange a pickup.

MON-FRI	SAT	SUN/HOL		
6:15 am	6:15 am			
:15	:15	NO SERVICE		
7:15 pm	7:15 pm	DERVICE		
	MON-FRI 6:15 am :15	MON-FRI SAT 6:15 am 6:15 am :15 :15		

vice does not operate from 9:15 am to 1:45 pm and 5:45 pm to 10:00 pm

CAN'T FIND YOUR LINK?

LYNX has 22 brochures, listed below, to help you find your bus. Each one shows the Links serving a certain area, like Fern Park, or a particular service, like LYMMO. You can also use the table to the right, which shows each Link and the brochure it appears on. Note that some Links are shown on more than one brochure.

LYNX BUS SERVICE BROCHURES

- Apopka SuperStop
- **B** Colonial Plaza SuperStop
- O Colonial Dr East/West
- ៙ Colonial Dr West/West Oaks Mall
- E Destination Parkway
- F Dixie Belle Dr & Gatlin Ave
- **(G**) FastLink Services
- Fern Park SuperStop \oplus
- \bigcirc Florida Mall SuperStop
- J Haines City
- Kissimmee Intermodal Station K

QUESTIONS?







- LYNX Central Station **(M)** LYMMO
- (N)Orlando International Airport 0
- Poinciana Walmart Center P Rosemont SuperStop
- 0 Sanford Seminole Centre
- R SunRail Connections
- (\mathbb{S}) UCF Area
- ⓓ Disney Area
- 0 Washington Shores SuperStop
- Winter Park Village Area \heartsuit



Follow us on Twitter @lynxbusorlando

Link	Brochure	Li
1	®Ø	38
3	E	40
6	RE	42
7	ULR	44
6 7 8	EL	45
9	PRV	46
10 11	(K)	46
11	<u>L</u> NR	48
13	BLS	49
14	®V	50
15	L)	51
18	<u>K</u> UR	54
20	<u> </u>	55
21	L U	56
23		57
24	U	58
25	L	10
26	K0	10
28	CL	10
29	CL	10
34	0R	10
36		10
37	\bigcirc	10

Link	Brochure	Link	Broc
38	EL	111	E(
40	LR	125	0
42	EUNR	208	(K)
44	A	300	$\mathbb{O}($
45	QR	301	
46E	QR	302	P (
46W	QR	303	1
48	© L	304	$\mathbb{O}($
49	©L	305	
50	ŪŪ	306	00
51	BLN	313	B (
54	$\bigcirc \mathbb{C}$	319	$\mathbb{D}($
55	K	405	
56	®(T)	416	00
57	KU	426	0
58	E	427	J
102	HURV	434	R
103	H0	436N	A (
104	CUS	436S	(F)
105	COL	443	P(
106	ALP	445	A (
107	UU	FastLi	
108	()(K)	17-92	6)

nk	Brochure	Link	Brochure	
1	EUNR	FastLi	nk (continued)	
25	DLR	418	GUR	
)8	(K) (R)	441	GUKL	
00	ŪŪ	KnightLYNX		
)1	\bigcirc	210, 211, 212 (\$)		
)2	PT			
)3	\mathbf{O}	LYMMO		
)4	ŪŪ	\mathbb{L}	Orange Line	
)5	\bigcirc	M	Grapefruit Line	
)6	00	NeighborLink		
3	BL	601	0	
9	\mathbb{O}	603	0	
)5	A	604	0	
6	00	611	D	
26	0	612	© D	
27	Q	613	D	
34	RS	621	(S)	
36N	A ₩ R	622	S	
36S	FHN	631	K	
43	PRV	632	K	
45	(A)(D)	641	E	
stLink		651	QR	
7-92	OOU	652	A ₩ R V	