WELCOME ABOARD! LYNX operates 79 Links to great places throughout Central Florida. If you don't see your destination here, CONTACT US and we can connect you to the right Link for your trip. Riding LYNX is also easy on your wallet. You can pay for your trip as you board the bus: ONE RIDE | ALL-DAY LYMMO \$2.00 \$4.50 is currently Fare Free. Regular Regular Please see individual Link schedules for more \$1.00 \$2.25 information. EXACT FARE REQUIRED with LYNX discount fare ID with LYNX discount fare ID No change given. Ready to roll? Look inside for more info... Public Notice of Title VI Rights The Central Florida Regional Transportation Authority d/b/a LYNX: LYNX operates its programs and services without regard to race, color, and national origin in accordance with Title VI of the Civil Rights Act. Any person who believes they have been aggrieved by any unlawful discriminatory practice under Title VI may file a complaint with LYNX.

Complaint with Linux.

For more information on LYNX' Civil Rights Program, and the procedures to file a complaint, contact, 407-841-2279 ext. 6171, email TitleGofficer@golynx.com, or visit our administrative office at 455 N. Garland Avenue, Orlando, Florida 32801. For more information, visit www.golynx.com.

Inquiries or complaints related to Title VI may be sent in writing to LYNX Title VI Officer, 455 N. Garland Avenue, Orlando, Florida 32801.



BROCHURE KISSIMMEE INTERMODAL STA. Links 10, 18, 26, 55, 56, 57, 108, 155, FL407, FL441, 612. NL831 **DIRECT SERVICE TO:** Florida Mall **Poinciana Downtown** Orlando

Sand Lake Road **SunRail Station** St. Cloud The Loop

Effective: **DECEMBER 2023**



Meadow Woods

SunRail Station

Plaza Del Sol

Other accessible formats available upon request

Tupperware SunRail Station

SUNRAIL

(ii) 855.RAIL.411

sunrail.com Easy LYNX connections

Washington Shores



Cypress Pkwy

POINCIANA

ST. CLOUD Runnymede

192

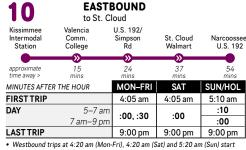
E 10th St

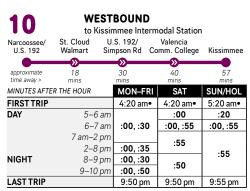
Live Oak Ln

(612)

EFFECTIVE DECEMBER 2023 - ALL BUS SERVICE FREQUENCIES ARE APPROXIMATE AND SUBJECT TO CHANGE

Times indicate departures from the BEGINNING of the route. Diagrams show major points on each Link - buses make additional local stops along the way.





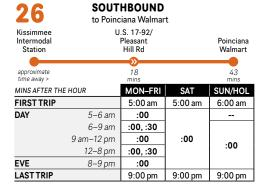
18	-	INBOU to LYNX	JND Central Stat	tion	
Kissimmee Intermodal Station	Valencia Comm. College	Meado Wood SunRa	ls Road	Ave/	LYNX Central Sta. St - Bay X
approximate time away >	13 mins	52 mins	69*	83 mins	100 mins
MINUTES AFT			MON-FRI	SAT	SUN/HOL
FIRST TRIP	1		4:35 am	4:30 am	
DAY	5	-8 am	:30		
	8	3–9 am	:30		
	9 am-	-12 pm	:25		
	12	2–2 pm	:30	:30	١
	2	?–4 pm	:25		NO SERVICE
	4	-5 pm	:30		DENVIOL
	5	-6 pm	:35		
EVE	6	6–7 pm	:40	./ 0*	
	7-	-10 pm	:25	:40*	
LAST TRIP			9:25 pm	9:40 pm	

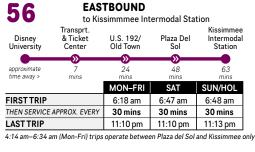
* Link 18 trips leaving Kissimmee Intermodal starting at 6:40 p.m. end at

18	t	o Kissin	nmee Intern	nodal Station	า
LYNX Central Sta. - Bay X I	Orange Ave/ Michigan St	Sand La Road SunRa	Woods	Comm.	Kissimmee Intermodal Station
approximate time away >	16 mins	29* mins	48 mins	87 mins	101 mins
MINUTES AFT	ER THE HOU	R	MON-FRI	SAT	SUN/HOL
FIRST TRIP			5:30 am	5:30 am	
ALL DAY	6 am	–7 pm	:30	:30	NO SERVICE
LAST TRIP			7:30 pm	7:30 pm	SERVICE

NORTHBOUND

26		MBOUND mmee Interm	odal Station	
Poinciana Walmart		.S. 17-92/ Pleasant Hill Rd		Kissimmee Intermodal Station
		- >>		—
approximate time away >		21 mins		38 mins
MINS AFTER TH	E HOUR	MON-FRI	SAT	SUN/HOL
FIRST TRIP		5:10 am	6:10 am	6:10 am
DAY	5–6 am	:10, :40		
	6-10 am	:05, :35		
	10 am-1 pm	:05		
	1–4 pm	:05, :35	:10	:10
	4-5 pm	:05, :40	:10	.10
	5–8 pm	:10, :40		
EVE	8–10 pm	:10		
LAST TRIP		9:10 pm	9:10 pm	9:10 pm
		,		





56		TBOUND It Disney Wor	ld	
Kissimmee Intermodal Station	Plaza Del Sol	U.S. 192/ Old Town	Transprt. & Ticket Center	Disney University
approximate time away >	18 mins	41 mins	58 mins	64 mins
MINUTES AFTE	R THE HOUR	MON-FRI	SAT	SUN/HOL
FIRST TRIP		5:30 am	5:30 am	5:30 am
THEN SERVICE	APPROX. EVERY	30 mins	30 mins	30 mins
LAST TRIP		11:00 pm	11:00 pm	11:00 pm
Service interru	ption at Disney Ur	niversity during fi	reworks event	: 8:30-10:30 pn

55		BOUND nmee Interm	nodal Station	
Cagan Ridge Blvd		U.S. 192/ Old Town	Plaza Del Sol	Kissimmee Intermodal Station
	_	-»	-»	_
approximate time away >	8 mins	29 mins	48 mins	58 mins
MINUTES AFTE	R THE HOUR	MON-FRI	SAT	SUN/HOL
FIRST TRIP		5:10 am	6:09 am	6:08 am
DAY	5–6 am	.10 ./0		
	6-7 am	:10, :40	:09. :39	.00 .00
	7–8 am	:10, :35	:09, :39	:08, :38
	8–9 am		:09, :40	:08, :40
	9–10 am		:10, :38	:08, :37
	10-11am	.05.25		:07, :36
	11 am-12 pm	:05, :35	:07, :37	:06, :36
	12–1 pm			:06, :35
	1–2 pm		:05, :35	:04, :34
	2–3 pm	:00.:30	:05, :34	:03, :31
	3–4 pm	:00,:30	:04, :30	:01, :31
	4–5 pm	:05, :35	:02, :32	:00, :31
	5–6 pm	.05, .55	:13, :43	:07, :38
	6–7 pm	:10, :40		:08, :38
EVE	7–8 pm	:10, :35	:08, :38	:09, :39
	8–10 pm	:00, :30		:08, :38
LAST TRIP		9:30 pm	9:38 pm	9:38 pm
	n Cagan Ridge Blvd a 5:00 pm to 9:30 pm			6:00 am

			р
John Young Pkwy/ Osceola Pkwy	South Park Circle	John Young Pkwy/ Americana Blvd	Washington Shores SuperStop
22 mins	42 (38 Sat) mins	54 (48 Sat) mins	64 (57 Sat) mins
R THE HOUR	MON-F	RI SAT	SUN/HOL
	5:20 an	n 5:15 am	
6 am-4 pm	:15		NO
		:15	SERVICE
•	7:20 pn	n 7:15 pm	1
	John Young Pkwy/ Osceola Pkwy 22 mins R THE HOUR 6 am-4 pm	to Washington Sh John Young Pkwy/ Osceola Pkwy 22 22 42 (38 Sat) mins R THE HOUR 6 am-4 pm 4-7 pm 150 120	Pkwy/ Osceola Pkwy Park Circle Americana Blvd 22 42 (38 Sat) mins R THE HOUR MON-FRI 5:20 am 6 am-4 pm 4-7 pm :20 :15

to Kissir	nmee Inter	modal Station	ı
John Young Pkwy/ Americana Blvd	South Park Circle	John Young Pkwy/ Osceola Pkwy	Kissimmee Intermodal Station
10 mins	21 mins	48 (42 Sat) mins	67 (59 Sat) mins
R THE HOUR	MON-FRI	SAT	SUN/HOL
	5:30 am	5:20 am	
6 am-3 pm	:30		
3–5 pm	:25	:20	NO SERVICE
5–8 pm	:30		JERVICE
	8:30 pm	8:20 pm	
INROI		8:20 pm	
	John Young Pkwy/ Americana Blvd 10 mins R THE HOUR 6 am-3 pm 3-5 pm 5-8 pm	John Young Pkwy/ Americana Blvd Circle 10 21 mins 11 mins 12 THE HOUR 6 am−3 pm 3−5 pm 125 5−8 pm 130	Pkwy/ Americana Blvd Circle Osceola Pkwy 10

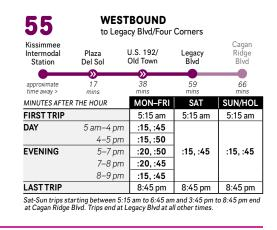
100	to Flori	da Mall		
Kissimmee Intermodal Station	(O.B.T./ Hunters Creek Blvd		Florida Mall
		- <u>></u>		
approximate time away >		16 mins		44 mins
MINUTES AFTER	THE HOUR	MON-FRI	SAT	SUN/HOL
FIRST TRIP		4:35 am	4:40 am	4:45 am
DAY	5–6 am	:05, :35		:15, :45
	6–9 am			.15, .45
	9 am-1 pm	:10, :40	:10, :40	:10, :40
	1–6 pm	110,140	.10, .40	.10, .40
	6–7 pm			:10, :45
NIGHT	7–10 pm	:00, :30		:20, :50
LAST TRIP		10:00 pm*	10:10 pm	9:20 pm

108		OUND nmee Intern	nodal Statio	n
Florida Mall	(O.B.T./ Hunters Creek Blvd		Kissimmee Intermoda Station
approximate time away >		26 mins		43 mins
MINS AFTER TH	E HOUR	MON-FRI	SAT	SUN/HOL
FIRST TRIP		5:15 am	5:10 am	5:35 am
DAY	5–7 am	:15, :45		.05 .05
	7–8 am			:05, :35
	8-9 am	:10, :40		:05, :40
	9–11 am		.40 .70	
DAY/EVE	11 am-8 pm	:05, :35	:10, :40	.10 ./0
	5 pm only	:10, :40		:10, :40
NIGHT	8–9 pm	:15, :45		
	9–10 pm	:15,:45		:10, :55
	10–11 pm	:20, :50	:10	
LAST TRIP		11:50 pm•	10:10 pm	9:55 pm

EASTBOUND Tupperware SunRail Station to Osceola Pkwy

SunRail Station S	Pkwy/ impson Rd		SunRail Station
			-
approximate time away >	18-20 mins		40-42 mins
MINUTES AFTER THE HOUR	MON-FRI	SAT	SUN/HOL
FIRSTTRIP	5:20 am		
AM PEAK 5:15–7:45 am	:20, :50		
LASTTRIP	7:45 am	NO	NO
FIRST TRIP	4:20 pm	SERVICE	SERVICE
PM PEAK 4:20–6:50 pm	:20, :50		
LASTTRIP	6:50 pm		

155		'BOUND ware SunRai	Station to	The Loon
Tupperware SunRail Station		Oyers Blvd/ gle's Reserve Blvd		Tupperward SunRail Station
approximate time away >		15-17 mins		30-34 mins
MINUTES AFTE	R THE HOUR	MON-FRI	SAT	SUN/HOL
FIRST TRIP		6:05 am		
AM PEAK	6:05-8:05 am	:05, :35		
LAST TRIP		8:05 am	NO	NO
FIRST TRIP		4:35 pm	SERVICE	SERVICE
PM PEAK	4:35-7:05 pm	:05, :35		
LAST TRIP		7:05 pm		



WESTBOUND

to Kissimmee Intermodal Station

NO

SERVICE

LYNX Central Sta. - Bay D

407

LAST TRIP

441

Station

Orlando VA Medical Ctr.		Orlando ternational Airport		Kissimmee Intermodal Station
approximate time away >		17 mins		54 mins
MINUTES AFTER 1	THE HOUR	MON-FRI	SAT	SUN/HOL
FIRST TRIP		6:30 am	6:25 am	
DAY	7–9 am	:35	:25	1
	1–3 pm	./ 5	:35	NO SERVICE
EVE	5–7 pm	:45	:40	JERVICE
LAST TRIP		7:45 pm	7:40 pm	1
			7.10 p	
407 Kissimmee Intermodal Station		BOUND Nona/VA Me United Te Asso	dical Ctr I States nnis ciation	Lake Nona, Orlando VA Medical Ctr
Kissimmee Intermodal	to Lake I Orlando International	BOUND Nona/VA Me United Te Asso	dical Ctr States	Orlando VA
Kissimmee Intermodal Station	to Lake Orlando International Airport 38 mins	BOUND Nona/VA Me United Te Asso	dical Ctr d States nnis ciation	Orlando VA Medical Ctr
Kissimmee Intermodal Station approximate time away >	to Lake Orlando International Airport 38 mins	BOUND Nona/VA Me United Te Asso	dical Ctr I States Innis Ciation	Orlando VA Medical Ctr 66 mins

12-2 pm

4-6 pm

O.B.T./

Central FL. Pkwy

INBOUND

:30

6:30 pm

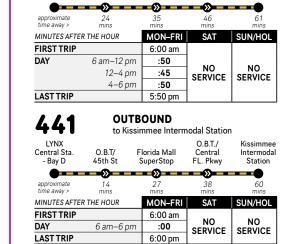
to LYNX Central Station

Florida Mall SuperStop

:30

6:30 pm

O.B.T/ 45th St



	RTHBOUND ake Nona)	
Narcoossee Rd/ U.S. 192	Narcoossee Rd, Cyrils Dr	/	Hartwell Ct/ Laureate Blvd
approximate time away >	16 mins		44 mins
MINS AFTER THE HOUR	MON-FRI	SAT	SUN
FIRST TRIP	5:10 am	5:05 am	6:05 am
ALL-DAY	:05	:05	:05
LASTTRIP	9:05 pm	9:05 pm	9:05 pm
to l	UTHBOUND J.S. 192/Narcoo	ssee Rd	, ,
619 sc	UTHBOUND	ssee Rd	9:05 pm
612 to U	J.S. 192/Narcoo Narcoossee Rd, Cyrils Dr	ssee Rd	Narcoossee Rd/ U.S. 192
612 SC to I	J.S. 192/Narcoo Narcoossee Rd, Cyrils Dr	ssee Rd	Varcoossee Rd/ U.S. 192
612 SC to I	J.S. 192/Narcoo Narcoossee Rd, Cyrils Dr	ssee Rd	Narcoossee Rd/ U.S. 192
612 to U	J.S. 192/Narcoo Narcoossee Rd, Cyrils Dr	ssee Rd	Varcoossee Rd, U.S. 192
612 SC to l	J.S. 192/Narcoo Narcoossee Rd, Cyrils Dr 30 mins	ssee Rd / I	Narcoossee Rd, U.S. 192 46 mins

NEIGHBORLINK North Kissimmee / Buena Ventura Lakes NeighborLink 831 operates in a service area bordered by Simpson Road, Boggy Creek Road, Osceola Parkway and

John Young Parkway with stops at Tupperware SunRail Station and Valencia College Osceola Campus (connect with Links 10 and 18). It will also connect with Links 10, 18, 26, 55, 56, 57, 108, 155 and FastLink 407 and 441 at the LYNX Kissimmee Intermodal Station.

Passengers can book their ride using the RIDES ON DEMAND app or by calling 407-244-0808.

To Tupperware SunRail Station

MINUTES PAST EACH HOUR	MON-FRI	SAT	SUN/HOL
FIRSTTRIP	6:35 am		
ALL-DAY	:35*	NO SERVICE	NO SERVICE
LASTTRIP	10:05 pm	OZ.WIOZ	O E I I I I
* 30 minute service after 9:35 nm		*	

^{-:- 0-11-}

Link Brochure

To Valencia College Osceo	la Campus		
MINUTES PAST EACH HOUR	MON-FRI	SAT	SUN/HOL
FIRSTTRIP	6:20 am		
ALL-DAY	:20	NO SERVICE	NO SERVICE
LASTTRIP	9:30 pm	0202	0202
	,		

CAN'T FIND YOUR LINK?

LYNX has 21 brochures, listed below, to help you find your bus. Each one shows the Links serving a certain area, like Fern Park, or a particular service, like LYMMO. You can also use the table to the right, which shows each Link and the brochure it appears on. Note that some Links are shown on more than one brochure.

LYNX BUS SERVICE BROCHURES Apopka SuperStop

(C)	Apopka Soper Stop
$^{\circ}$	Colonial Plaza SuperStop
©	Colonial Dr East/West

Colonial Dr West/West Oaks Mall

(E) Destination Parkway

Dixie Belle Dr & Gatlin Ave

 \oplus Fern Park SuperStop

Kissimmee Intermodal Station

(G) FastLink Services Florida Mall SuperStop

LYNX Central Station



407.841.LYNX



(N)

0

(P)

Disney Area

(U) Washington Shores SuperStop (V) Winter Park Village Area

Orlando International Airport

Poinciana Walmart Center

Rosemont SuperStop





Link	Brochure	Link	Brochure
1	RV	40	<u>L</u> RU
3	(F)(L)	42	E (I) N R
6	B F	44	A
7	(I)(L)	45	@R
8	E L	46E	@R
9	PRV	46W	@R
10	(K)	48	©(L)
11	LNR	49	©(L)
13	BLS	51	BLN
15	(L)(S)	54	0 0
18	KUR	55	(K)
19	L 0	56	(K)(T)
20	<u>(L)(U)</u>	57	(K)(U)
21	L 0	102	$\mathbb{H}\mathbb{L}\mathbb{R}\mathbb{V}$
23	PRV	103	H@
24	0	104	$\mathbb{B}\mathbb{C}\mathbb{L}\mathbb{S}$
25	<u>(L)(U)</u>	105	© D L
26	(K)(O)	106	ALP
28	©(L)	107	① ()
29	© L	108	①®
34	@R	111	E (I) N R
36	$\mathbb{L}\mathbb{U}$	125	D L R
37	①	155	(K)(R)
38	E L	300	(L)(T)

0.04	②
301	<u>U</u>
302	PT
303	T (0)
304	T
306	ORT
307	①
350	EUT
405	A
416	0
426	0
434	RS
436N	AHR
436S	FHN
443	PRV
612	(K)

FastLi	nk
407	(GKN)
418	G ∪ R
441	@()(K(L)
LYMM	0
$\mathbb{L}^{\mathbb{M}}$	Orange Line
$\mathbb{L}M$	Lime Line
	Lime Line Grapefruit Line
M	
Meighl	Grapefruit Line OorLink
Meighl	Grapefruit Line
Meighl	Orapefruit Line OorLink OOR
Neighl 601 604 811	Grapefruit Line porLink 0 0 R

Link Brochure

813 (\$) 821 822 \odot 831 (K)(R) 841 Œ (Q)(R) 851 AHRV